Aberdeenshire Coastal Path

MerCHAT

Mearns Coastal Trail

Tangleha' Artists' Collective

Platinum Jubilee Coastal Path

Overarching Trust

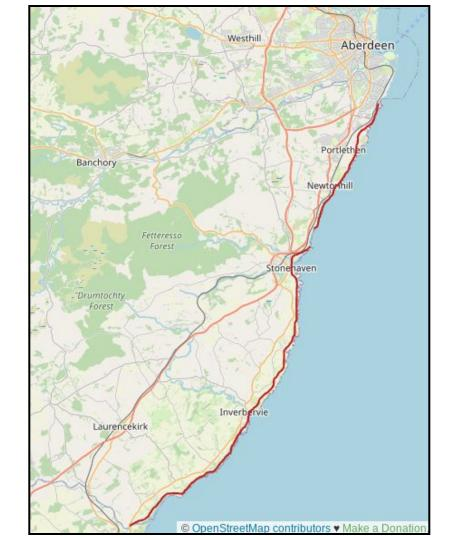


River North Esk to Cullen

Approx 140 miles / 200+ km
Approx. 4000+ m ascent (S to N)

Kincardineshire
City of Aberdeen
Aberdeenshire
Banffshire





Tangleha' Artists' Collective Kincardineshire Stretch

65 km or 40 miles

From River North Esk to Cove

Mainly grass except where other material is in place

Path furniture where needed and agreed



Southern meeting point with Angus Coastal Path - the old railway viaduct over the River North Esk just south of St Cyrus

We have surveyed virtually the entire southern section; discussed concerns and solutions with landowners; Met nearly all the Community Councils and many other Stakeholders

St Cyrus National Nature Reserve

Just one of a number of Reserves and SSSI's

also RSPB Fowlsheugh Forvie NNR etc



Low lying section at Seagreens

St Cyrus to Johnshaven: the only prolonged low lying local section and so vulnerable to sea erosion





Old Coastal Route

Pre-Coach Road

Here just north of Johnshaven

We aim to use established routes where possible



North of Inverbervie

Route is largely along cliff tops and so safe from sea erosion

Indents in the coast; gulleys; land drainage remain challenges

Agricultural land use is often maximised

Field margins can be narrow





Agricultural Land Use


Set Aside makes a great path

with conditions

Coastal Path in principle but some stretches are impassable

Here below the Todhead Light

Inland route is inevitable





Magnificent
Sea Cliffs
with fantastic
views and
abundant
wildlife

Heritage, Culture and the Environment

Interpretation Boards, QR Codes etc

Community Engagement

Consultation and Partnership
Volunteers are a key element of
the project





Stonehaven War Memorial

Many established Paths are already in place

<u>Partnerships</u>

Working in partnership with local well established path networks





Council
Partnership
and
Linking Paths

Den of Cowie to Skatie Shore Path

Other longer inland paths



Skatie Shore

The NE end of the Highland Boundary Fault

Some sections remain unsurveyed

The Aberdeenshire Coastal Path Project will take a few years to complete

Overarching Trust
Route - Surveying, Meetings, Solutions
Community Engagement
Funding



Challenges north of Stonehaven


- A92
- Railway
- Coastline
- Quarries
- Shooting Range
- Settlement
- New Building
- Industry



Some are not even on the mapping yet!

Sometimes we will have to take the route inland but never more than a kilometre from the coast

We will aim to avoid road walking as much as possible



The northern end in Cove

and the start of the Aberdeen Coastal Trail

